

Planning Committee B

To be held on 16th August 2023

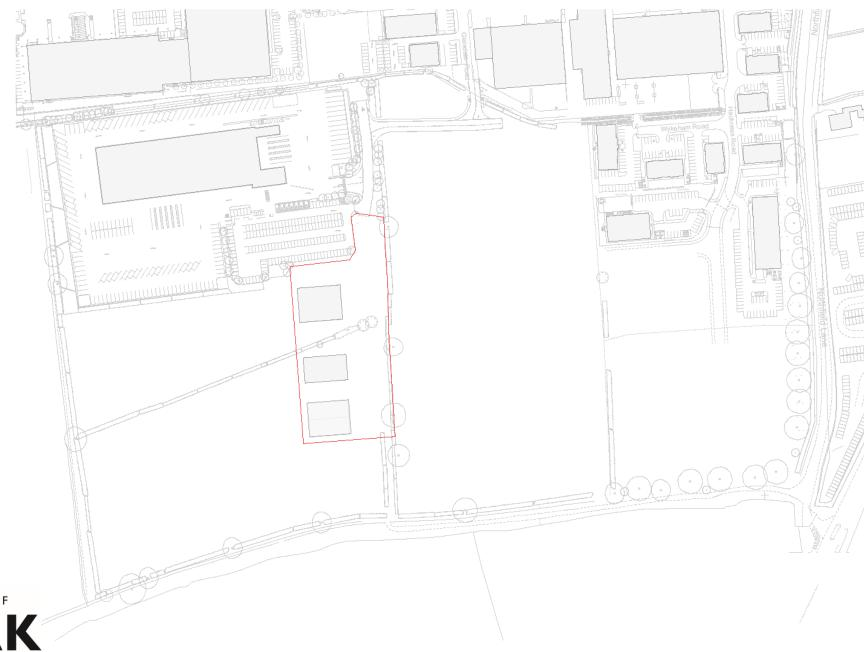
22/02605/FUL - Land And Buildings Lying To The North West Of Moor Lane And Forming Part Of Oakwood Farm, Northfield Lane, Upper Poppleton, York

Change of use of 3no. existing agricultural buildings to use classes B2, B8 and E(g) to include; lighting, amendments to external materials and fenestration and additional hard standing to create new service yards, parking and access. Extension of Cropton Road to provide access to development from Northminster Business Park.



COUNCIL





B 24/3/2023 More landscape context shown A 11/1/2023 Amended in accordance with comment from 10/01/2023

York Place Studio 8 Britannia Street Leeds, LS1 2DZ

Northminster Properties Ltd.

Agricultural Buildings

Location Plan

s∞ 1:1250 @ A1 Date 19.12.2022 Drawing no. 3050 PL10

City of York Council Planning Committee Meeting - 16th August 2023





Google Earth Aerial Image





Front of Existing Buildings







Rear elevation of Buildings

View from neighbouring DPD Car Park



View of Buildings from Public Right of Way









Public Right of Way Entrance from North Field Lane

Current gated site access from Public Right of Way



Proposed new access



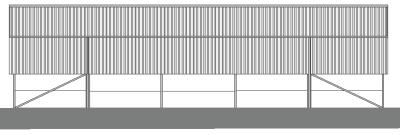


Proposed Site Layout (Extract)

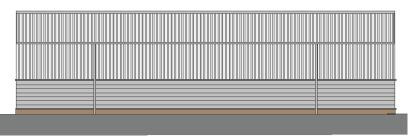




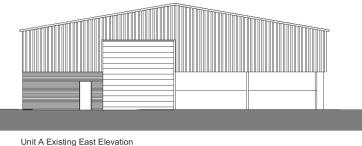
Existing and Proposed Elevations – Unit A



Unit A Existing North Elevation

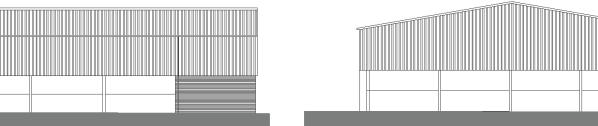


Unit A Proposed North Elevation

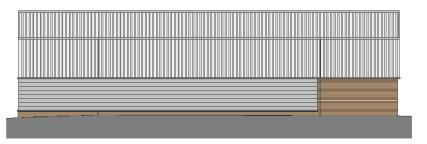




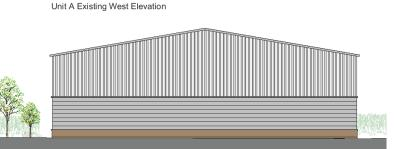
Unit A Proposed East Elevation



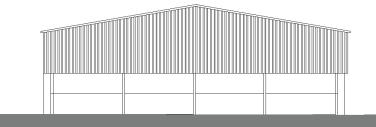
Unit A Existing South Elevation



Unit A Proposed South Elevation



Unit A Proposed West Elevation



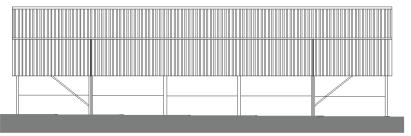


Agricultural Buildings

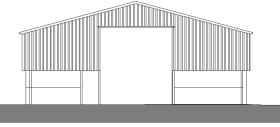
Unit A Extg and Proposed Elevations

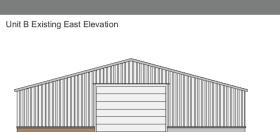


Existing and Proposed Elevations – Unit B

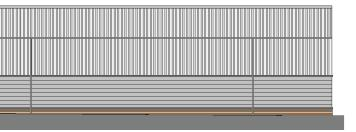


Unit B Existing North Elevation





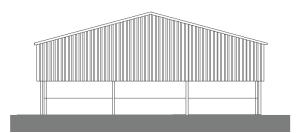
Unit B Proposed East Elevation



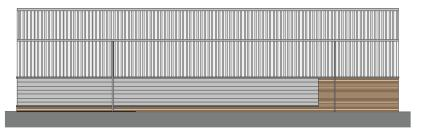
Unit B Proposed North Elevation



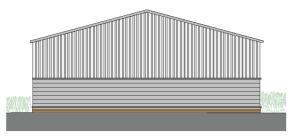
Unit B Existing South Elevation



Unit B Existing West Elevation



Unit B Proposed South Elevation



Unit B Proposed West Elevation



Revisions A 11/12/2/23 Amended in accordance with commen



Northminster Prope

Agricultural Buildings

Unit B Extlg and Proposed Elevations

Discovery BW

Clasted by TC


State 1.100 @ A1

Deep 7.11.2022

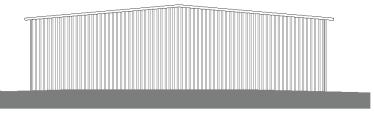
Decemper 3.050 PL09

Readon A


Existing and Proposed Elevations – Unit C



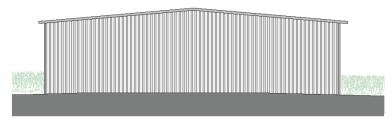
Unit C Existing North Elevation




Unit C Existing East Elevation



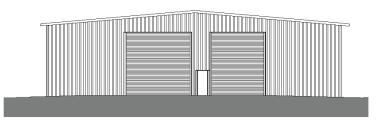
Unit C Proposed North Elevation




Unit C Proposed East Elevation



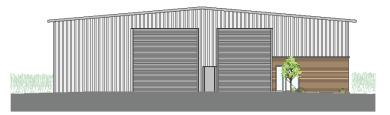
Unit C Existing South Elevation



Unit C Existing West Elevation



Unit C Proposed South Elevation



Unit C Proposed West Elevation





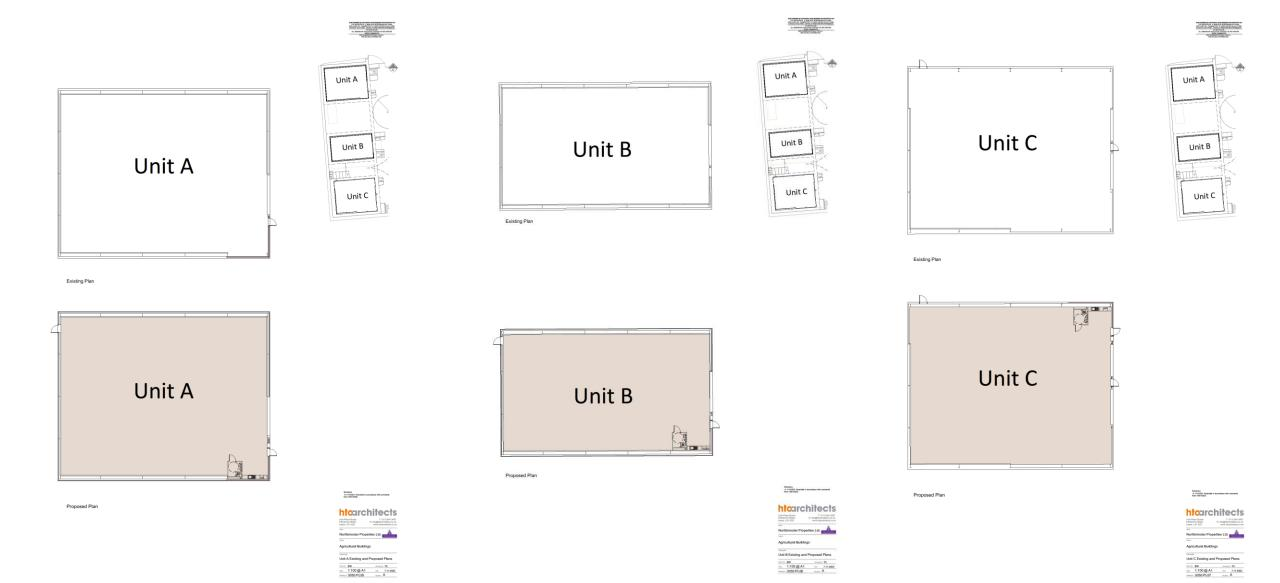
Northminster Properties Ltd.

Agricultural Buildings

Unit C Extg and Proposed Elevation

City of York Council Planning Committee Meeting - 16th August 2023



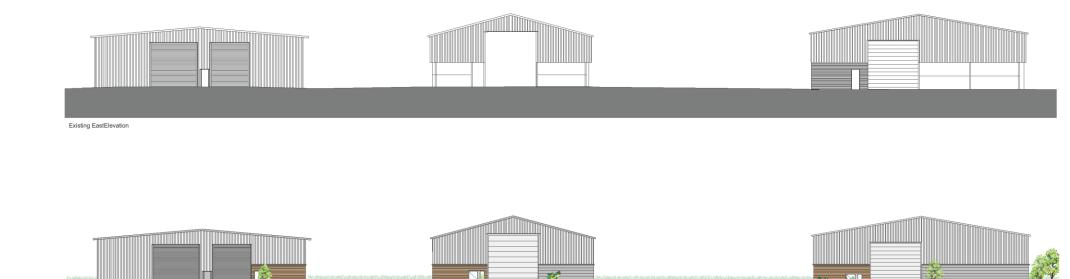




Existing and Proposed Floor Plans Units A, B and C

Existing and Proposed Long Elevation – Units A, B and C





Proposed East Elevation



